
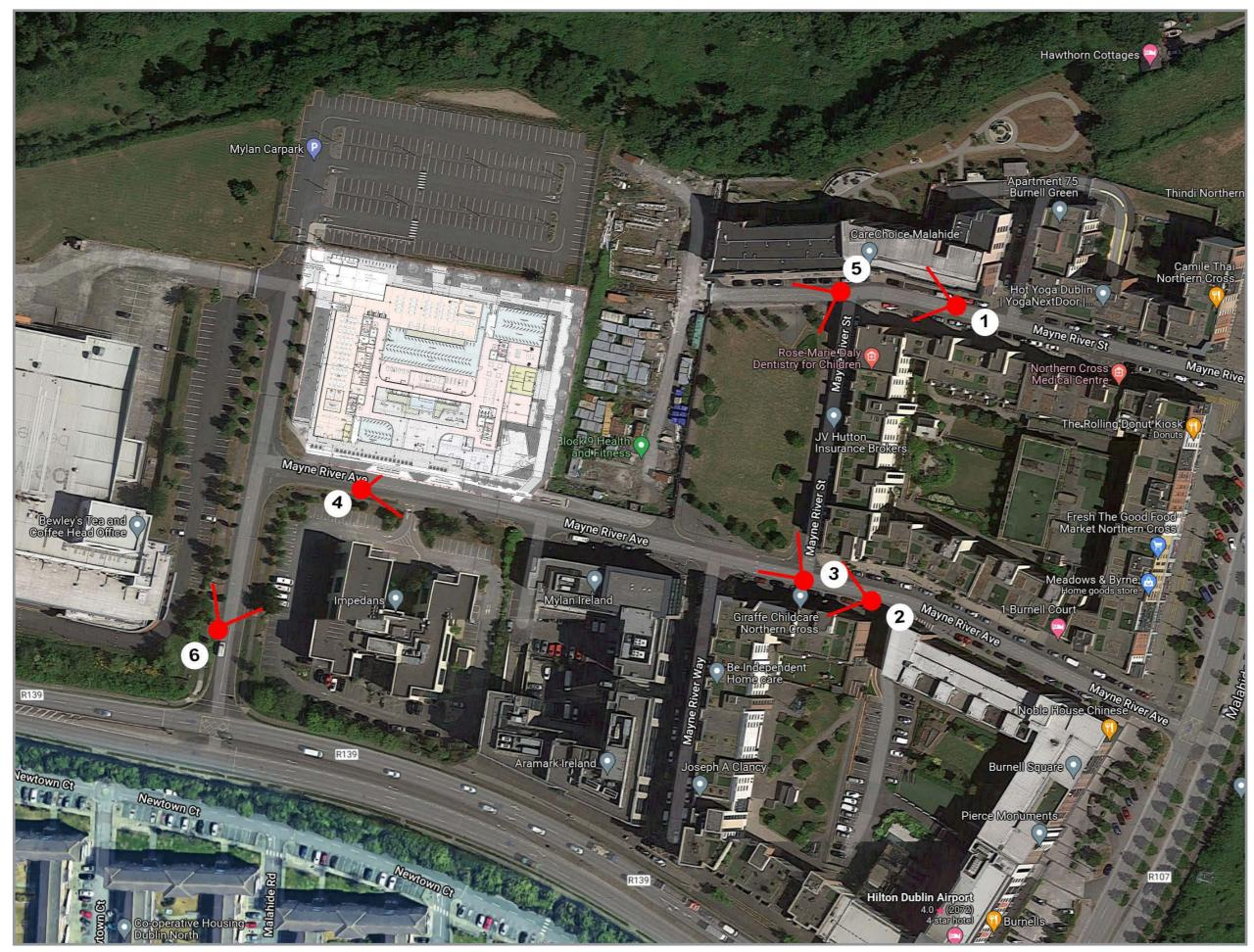
## ROSEMOUNT

## Northern Cross



Architects: Plus Architecture





This map is for view location purposes only. Please refer to Architects drawings for site layout and redline boundary.





Location	
View 1 Existing	





		1.	
$\cap$	ca	tion	1

View 1 - Site 2 Northern Cross






Eeeanon	
View 1 - Proposed	b





Location	
View 2 Existing	






	nation	
LOU	cation	

View 2 - Site 2 Northern Cross





LUC	unc	Л	

View 2 - Proposed





Location	
View 3 Existing	





$\cap$	ca	TIC	n
	$\sim \circ$		

View 3 - Site 2 Northern Cross





Localion	
View 3 - Proposed	





Location	
View 4 Existing	





LO	ca	tion
	00	

View 4 - Site 2 Northern Cross





Location View 4 - Proposed





Location	
View 5 Existing	





	ca	1716	n
-0			

View 5 - Site 2 Northern Cross





View 5 -	Proposed





Location		
View 6	Existing	





$\cap$	ca	TIC	n
	$\sim \circ$		

View 6 - Site 2 Northern Cross





Loca	hon

View 6 - Proposed

